# **Potential Landslides, Slope Failures and Cutting Failures associated with SW monsoon**

R.M.S.Bandara Director (Technical) National Building Research Organization Project Director (RLVMMP) Email:senarath12bndr@gmail.com 0718627020

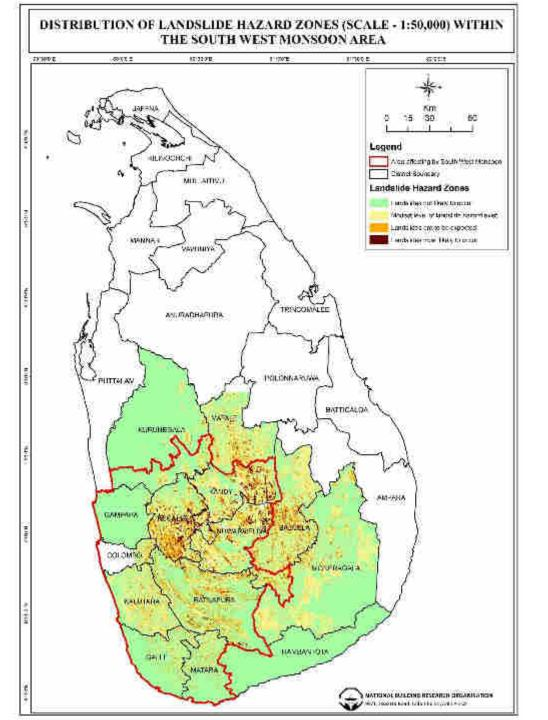


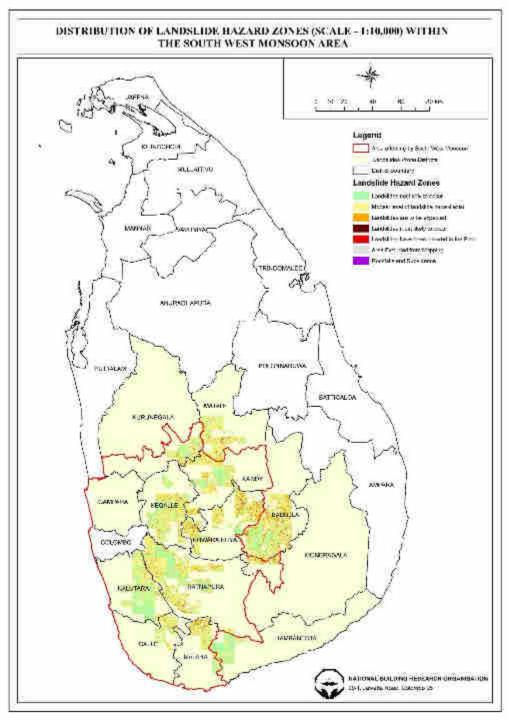












#### **Provinces**

Western, Sabaragamuwa, Central, Southern

### **Districts and respective DS divisions**

1. <u>Badulla :</u> Haldummulla

**<u>2. N-Eliya District:</u>** Ambagamuwa , Kothmale , Nuwara Eliya

**<u>3. Matale District:</u>** Wilgamuwa, Laggala-Pallegama (Riverstern). Not much affected, but get fairly heavy falls

<u>**4. Kandy District:**</u> Gangawatakorale, Yatinuwara, Udunuwara, Udapalatha, Gangaihalakorale, Doluwa, Deltota, Pasbagekorele and some areas of Harispatthuwa, Hataraliyadda, Pathadumbara, Galagedera, Pujapitiya, Akurana and Panwila

<u>5. Kegalle:</u> *High impact* - Aranayake, Bulathkohupitiya, Yatiyantota, Deraniyagala, Part of Dehiowita. *Medium impact* - Galigamuwa, Ruwanwella, remaining part of Dehiowita

<u>6. Ratnapura:</u> Ratnapura, Kuruwita, Eheliyagoda(Highest RF), Kirella, Ayagama, Kalawana, Niwithigala, Elaptha, Pelmadulla, Kahawatta, Opanayake Balangoda (Sabaragamuwa range)

**7. Kalutara:** Bulathsinhala, Baduraliya (Palindanuwara), Agalawatta, Walallawita, Ingiriya, and certain other GN divisions in Mathugama, Dodangoda, Horana, Millaniya, and Madurawala

**<u>8. Galle:</u>** All district may affect with cutting failures, but landslides are possible in Neluwa, Tawalama, Nagoda, Niyagama, Elpitiya, Yakkalamulla

**<u>9. Matara</u>**: All district may affect with cutting failures, but landslides possible in Kotapola, Pasgoda, Pitabeddera and Akuressa DS

**<u>10. Hambantota</u>**: Landslide possible in Katuwana, Walasmulla (Matara and Rathnapura district boarder). Mainly cutting failures are possible in Okewela, Weeraketiya, Belliatthe, Tengalle

**<u>11. Kurunegala:</u>** Hilly areas near to Gampaha and Kegalle boarder

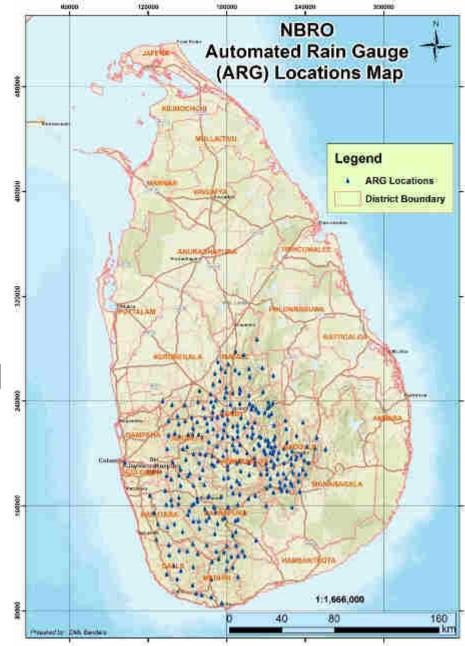
12. <u>Monaragala:</u> Generally, the hilly areas of Monaragala districts will not be affected

**<u>13. Colombo:</u>** Landslides possible in Seethawaka. Mainly Cutting failures are possible in Padukka, Kesbewa, Kaduwela, Kolonnawa, Malabe, Maharagama, Homagama

**<u>14. Gampaha</u>**: Mainly Cutting failures are possible in Attanagalle, Dompe, Mahara, Mirigama

# NBRO readiness

- Landslide EW will be issued based on short range forecasts issued by Met Dept and real time rainfall data received from <u>328</u> automated rain gauges located around the Central Highland of the country. EWC will be operated 24/7.
- EW will be issued to DMC for dissemination to the relevant authorities and communities.
- Community Base Early Warning (CBEW) group will be coordinated and encouraged for self evacuation whenever possible and necessary.
- Field investigations of landslide susceptible/potential sites for complying with complains by public/Govt. authorities will be carried out by field staff allocated in each district.



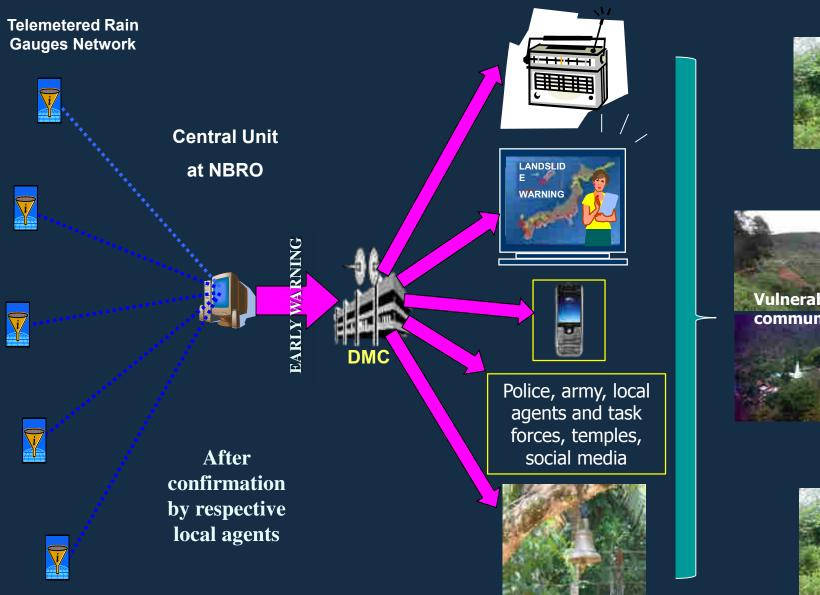
# Warning and Evacuation in Sri Lanka

#### Defined standard threshold limits of the Rainfall for landslides

Watch	75 mm/day		
Alert	100mm/day		
(Get ready to evacu	uation under short notice)		

#### **Evacuation, Off limit 75 mm/hour or 150mm/day**

#### General Landslide Early Warning and dissemination System Based on Rainfall



#### Evacuation



Evacuation

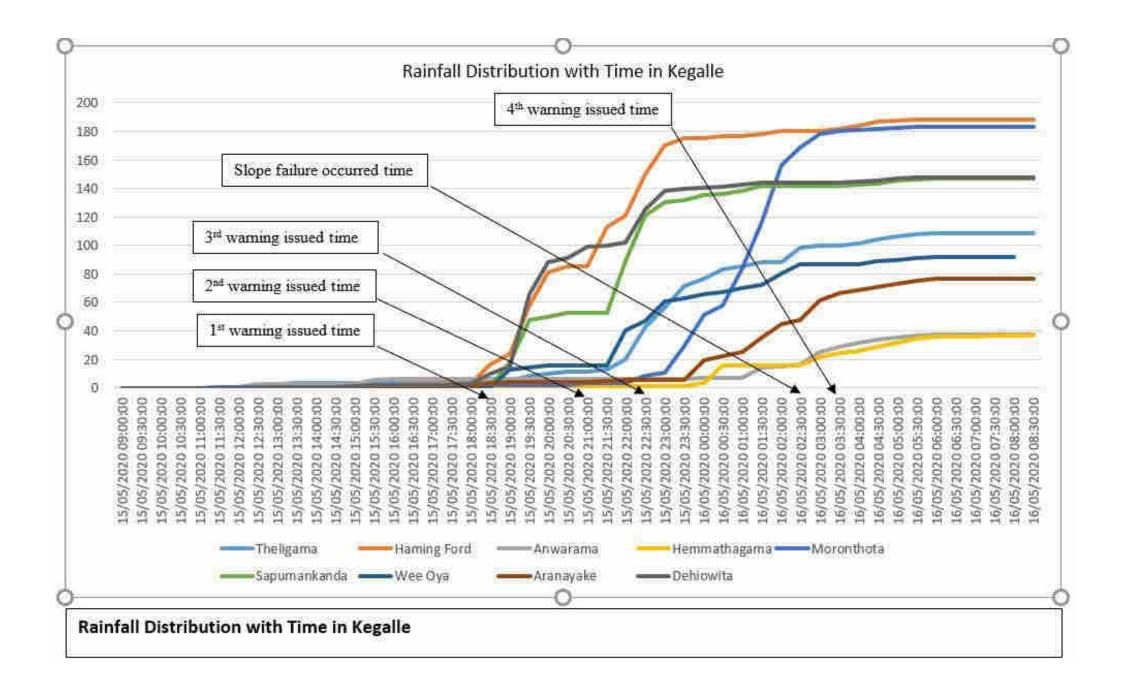
enildele Karty Warning namet Spite oost eorigen ook asterfag -geaklaachefikaans fermage ID : LEWM-16-05-20	22			
pulata : A <sup>®</sup> apidato	n (m. 10.06 2021 Ya (0.00 last (m. 17.05 2021			
•••	SATIONAL BUILDING RESEARCE ORDER FATON BUILDING BUILDING RESEARCE ORDER FATON BUILDING BUILDING RESEARCE ORDER FOR SUBJECT AND ADDRESS OF STREAM SUBJECT OF STREAM AND ADDRESS OF STREAM BUILDING BUILDING FOR STREAM			
Vanag bergi Vang Constole Million efforti Sellipari Man activa anis antrinen c	Internet word attention of the second time is the s			
	Andreampers and the period service and find there into a service production in their service of the substance service of a service service of the service service of the service service of the first service service of the service service of the first service service of the service service of the first service service of the service service of the service service service service of the service service of the service service service service service service service service service service service service s			
Wyang Met 2 Ann Gan Color Andre Wale 2 gelline Man Section 2,302 Methods 2,102 E contains and 2010 E contains and 2010 E contains	Any series to be a set of the assisting of mention, manifold with the set of the assistance of the set of t			
	p.5. Is unlikerentet singelikt im det and beisengens om het beise finder provider and begehand ersentet ergebenentet. Som erste ander in der beise ungesten Bilogisk beeftagt auf Besch Beisen.			
	And the soluble of the part. If form the exercise choice, if the second stress seconds the cash is balance to use the transmission over folders, not the cashing follows and proceededness applies that is applied and the soluble cash is balance to applied and the mean is applied and work it. In the soluble of the soluble cash is balance to an integrit of the doll were not used in the shall program that has doll to applied and means in the soluble cash.			
	arta in unbalerenario emplite in del ano balarenero ing ign-polati intella evic bida elpre- eren espera facilitativa data elpre-etari per control escapite accidente adhagine esperare cadepre intelliper			

Locations for Potential Risk නායයාමේ අවදානම පැවතිය හැකි පුළේශ <b>සොදානා ළංකාලන්ග මාණා</b> ම					
District	Level 1 (Yellow)	Levil 2 (Amber)	Arrest Marriel		
Same	Southermalia Devicement Securitatian Devicements (DSD) and Securities at the				
ide:	1 Theoretime, 1 Galler Four Cellerch, 2 Gripting, 3 Geldingson, 3 Network, 3 Network, 3 Ny spinite and 4 Yorking Sciences Diversion of Sciences Diversion (SSD) and				
Ghene	surrounding atom 1 Agabreatia, 1 Balathoumlada, 2 Marthugansi, 1 Marthugansi, 1 Marthugansi, 2 Marum, 2 Marum, 2 Marumati and 3 Marumati Scorenatal Dorisonaria (DSD) and surrounding atom.				
Cogalite (	2 Datasetic and 2 Wardcapida Directoral Secretariat Directoral Secretari Directoral Secretariat D				
denes	1 Probablism Discoveral Secretariat Discovering(s) (DSD), and subcovering stress				
Lathapera	Hamupum, Nyuthigula, Kyriefla, Kalastuum, Yusyyuma, Hapotha, Kauputia, and Libeliyuqoidu				

	Divisional Secretarian Divisions(1) (DSD) and successful algorithms			
	fail and feat on the litelities may be with the bar optics the literature of the second	enals an identified on Sea		en hederen e
		عنيا تلاله سيسوقان		
All nemt 900 90 \$08x	l places which used special atto තමනා කැලෑ, පතාපයේ වන සිදුද දේශීය පල්කම් කොංච්ඨාශ තු	යාගේ හැකිය පැතිසේ ප්රාන්ත ල සින්සිට කැඳුකාර බංහුම	හා ඒ කමුත ඉදේශ	1000
Selar 6 minuted	ansese (Sflafepplianses noe F	t sanditrierae uni	हेक्से महेह्ला प्रियति द	an, gair
ಶಿಷಯತ್:	Al de laablik weende m dela soniterdig stad d egeneren gebigsde Bengeland geket o	146 United and a state	ED GOLINE RECEDES	d and area
	Sencentered (point) a	NULLINNOCESSORS.	summariante and	ancuito



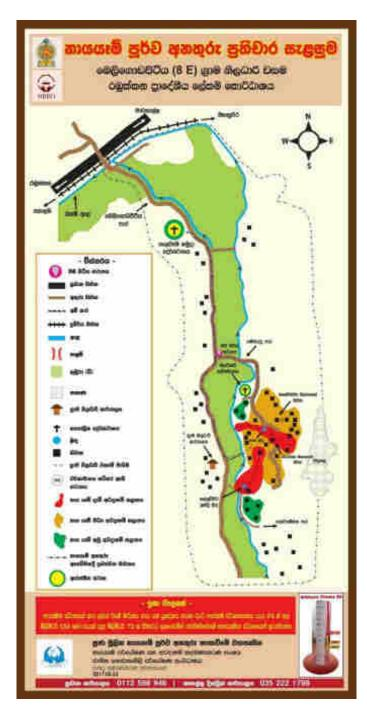




#### <u>Community Based</u> <u>Approach</u>







# **Field Investigation of Landslides**

Identification by direct observation of slope instability signs. <u>Site specific investigation approach</u> is used to identify potentially unstable locations. Decisions are mostly subjective and accuracy depend on the experience of the expert involved.



# If you live near steep hills

### What should you do???

## **1. Before Intense Storms**

## **2. During Intense Storms**

## **3. After Intense Storms**

#### **<u>1. Before Intense Storms</u>**

- Become familiar with the land around you.
- Support your local government to develop and enforce land-use and building ordinances.
- Watch the patterns of storm-water drainage on slopes near your home. Since drainage is a major problem, clear or advise to clear all drainage paths to facilitate free flow of storm water.
- Watch the hillsides around your home for any signs of land movement.
- •Contact your local authorities to learn about the emergency response and evacuation plans for your area, and develop your own emergency plans for your family and business.

### **2. During Intense Storms**

• Stay alert and stay awake: Many landslide and debris flow fatalities occur when people are sleeping.

• Listen for any unusual sounds that might indicate moving debris, such as trees cracking or boulders knocking together. So be prepared to move quickly. Don't delay! Save yourself, not your belongings.

•If you are in areas susceptible to landslides and debris flows, **consider** leaving.

•Be especially alert when driving: Watch the road for collapsed pavement, mud, fallen rocks, and other indications of possible landslides or debris flows.

### **3. After Intense Storms**

Keep looking for signs that the land is moving.

Landslides can occur even few hours or days after an intense or antecedent storms.

### What to do if you suspect immediate landslide danger!

- Inform affected neighbors.
- Make notice and sign bords.
- Leave the area quickly.
- Contact your Divisional Secretary, local authority, police

•If you sense strongly, close the road and evacuate the area and contact a consulting agency for an investigation (Grama Niladari, Divisional Secretary, DMC, NBRO) Apart from landslides and slope failures, cutting failures are a major threat. Inform and educate communities to minimize the use of areas close to unstable soil cuts, especially behind houses.

We have to aware and educate people to follow the above instructions and the advises issued by NBRO during rainy situations.

# Thank You



